

Discovering and Developing Oxide Gold in Idaho Bringing Black Pine Back into Production



April 2024 TSX:LGD | OTCQX:LGDTF

Cautionary Notes & Technical Disclosures

All statements in this presentation, other than statements of historical fact, are "forward-looking information" with respect to Liberty Gold within the meaning of applicable securities laws, including statements that address resource potential quantity and/or grade of minerals, potential size of a mineralized zone, potential expansion of mineralization and resource, the timing of and results of future resource estimate, PEAs and PFSs, expected capital costs, expected gold recoveries the potential upgrade of inferred mineral resources to measured and indicated mineral resources, timing of exploration and development plans and timing of obtaining permits or completing earn-in obligations at the Company's mineral projects. Forward-looking information is often, but not always, identified by the use of words such as "seek", "anticipate", "plan", "continue", "planned", "expect", "project", "predict", "potential", "targeting", "intends", "believe", "potential", and similar expressions, or describes a "goal", or variation of such words and phrases or state that certain actions, events or results "may", "should", "could", "would", "might" or "will" be taken, occur or be achieved. Forward-looking information is not a guarantee of future performance and is based upon a number of estimates and assumptions of management at the date the statements are made including, among others, statements that address future mineral production, reserve potential, potential size and/or grade of a mineralized zone, potential expansion of mineralization, potential type(s) of mining operation; proposed timing of exploration and development plans at the Company's mineral projects; timing and likelihood of deployment of additional drill rigs; successful delivery of results of metallurgical testing; the timing of a release on an initial or updated mineral resource report on any of our properties, the timing of a PEA or a PFS; assumptions about future prices of gold, copper, silver, and other metal prices, currency exchange rates and interest rates, metallurgical recoveries, favourable operating conditions, political stability, obtaining governmental approvals and financing on time, obtaining renewals for existing licences and permits and obtaining required licences and permits, labour stability, stability in market conditions, the impact from pandemics such as that of the novel coronavirus (COVID-19), availability of equipment, accuracy of any mineral resources, accuracy of any preliminary economic assessment, successful resolution of disputes and anticipated costs and expenditures. Many assumptions are based on factors and events that are not within the control of Liberty Gold and there is no assurance they will prove to be correct.

Such forward-looking information involves known and unknown risks, which may cause the actual results to be materially different from any future results expressed or implied by such forward-looking information, including, but not limited to, reliance of technical information provided by our joint venture partners or other third parties, changes in project parameters as plans continue to be refined; inability to upgrade inferred mineral resources to indicated or measured mineral resources or subsequently reserves; possible variations in grade or recovery rates; amount or timing of proposed production figures; current and proposed exploration and development; the costs and timing of exploration and development of new deposits; failure of equipment or processes to operate as anticipated; the failure of contracted parties to perform; future capital expenditures, exploration expenditures and other expenses for specific operations; estimated future working capital, the cost, timing and success of exploration activities generally, including the development of new deposits, the timing of the publication of any PEAs of PFSs, the timing, timeline and possible outcome of permitting or license renewal applications; the ability to maintain or convert the underlying licenses that comprise TV Tower in accordance with the requirements of the Turkish Mining Law, government regulation of exploration and mining operations, environmental risks, including satisfaction of requirements relating to the periodic submissions of Environmental Impact Assessments, the uncertainty of negotiating with foreign governments, expropriation or nationalization of property without fair compensation, adverse determination or rulings by governmental authorities delays in obtaining governmental approvals, government regulation of exploration and mining operations, and the application thereof in accordance with the rule of law, possible claims against the Company or its joint venture partners, the impact of archaeological, cultural or environmental studies within property areas, title disputes or claims, limitations on insurance coverage, the interpretation and actual results of historical production at certain of our exploration properties, changes in project parameters as plans continue to be refined; current economic conditions; future prices of commodities; possible variations in grade or recovery rates; failure of equipment or processes to operate as anticipated; the failure of contracted parties to perform; labour disputes and other risks of the mining industry; including impacts from pandemics such as that of the novel coronavirus (COVID-19): delays in obtaining governmental approvals, financing or in the completion of exploration as well as those factors discussed in the Company's Annual Information Form ("AIF") for the year ended December 31, 2023, dated March 28, 2024 under Liberty Gold's SEDAR+ profile at www.sedarplus.ca.

Although Liberty Gold has attempted to identify important factors that could cause actual actions, events or results to differ materially from those described in forward-looking information, there may be other factors that cause actions, events or results not to be as anticipated, estimated or intended. There can be no assurance that such information will prove to be accurate as actual results and future events could differ materially from those anticipated in such statements. Liberty Gold disclaims any intention or obligation to update or revise any forward-looking information, whether as a result of new information, future events or otherwise. Accordingly, readers should not place undue reliance on forward-looking information.

Peter Shabestari, CPG, Vice President of Exploration, Liberty Gold and Qualified Person under National Instrument 43-101 ("NI 43-101"), has reviewed and approved the contents of this presentation.

Unless stated otherwise, information of a scientific or technical nature in this presentation regarding the Black Pine properties is summarized, derived or extracted from, the following technical report:

"Technical Report on the Updated Mineral Resource Estimate at the Black Pine Gold Project, Cassia and Oneida Counties, Idaho, USA", effective January 21, 2023, and signed March 10, 2023, prepared by Ryan Rodney, CPG, of SLR International Corporation of Denver, Colorado; Gary L. Simmons of GL Simmons Consulting LLC of Larkspur, Colorado, both independent Qualified Persons under National Instrument 43-101; and Moira Smith, Ph.D., P.Geo., of Liberty Gold; See press release dated <u>February 15, 2024</u> for an update to the Mineral Resource.

Information of a scientific or technical nature in this presentation regarding our other properties can be found in the following reports:

- "Preliminary Economic Assessment and Independent Technical Report for the Goldstrike Project, Washington County, Utah USA", effective February 8, 2018, and signed July 16, 2018, prepared by SRK Consulting (Canada) Inc., of Vancouver, British Columbia ("SRK"), Golder Associates Inc. of Reno, Nevada ("Golder"), Kappes Cassiday and Associates of Reno, Nevada ("Kappes"), Advantage Geoservices of Osoyoos, British Columbia and GL Simmons Consulting LLC of Larkspur, Colorado; and

Each technical report has been filed under the Company's issuer profile on SEDAR+ at www.sedarplus.ca and on Liberty Gold's website at www.Libertygold.ca

Cautionary Note to United States Investors Concerning Estimates of Measured, Indicated and Inferred Resources

The information in this document, including any information incorporated by reference, and disclosure documents of Liberty Gold that are filed with Canadian securities regulatory authorities concerning mineral properties have been prepared in accordance with the requirements of securities laws in effect in Canada, which differ from the requirements of United States securities laws.

Without limiting the foregoing, these documents use the terms "measured resources", "indicated resources", "inferred resources" and "probable mineral reserves". Shareholders in the United States are advised that, while such terms are defined in and required by Canadian securities laws, the United States Securities and Exchange Commission (the "SEC") does not recognize them. Under United States standards, mineralization may not be classified as a reserve unless the determination has been made that the mineralization could be economically and legally produced or extracted at the time the reserve determination is made. United States investors are cautioned not to assume that all or any part of measured or indicated resources will ever be converted into reserves. Further, inferred resources have a great amount of uncertainty as to their existence and as to whether they can be mined legally or economically. It cannot be assumed that all or any part of the inferred resources will ever be upgraded to a higher resource category. Under Canadian rules, estimates of inferred mineral resources may not form the basis of feasibility, pre-feasibility or other technical reports or studies, except in rare cases. Therefore, United States investors are also cautioned not to assume that all or any part of the inferred resources exist, or that they can be mined legally or economically. Disclosure of contained ounces is permitted disclosure under Canadian regulations; however, the SEC normally only permits issuers to report resources as in place tonnage and grade without reference to unit measures. Accordingly, information concerning descriptions of mineralization and resources contained in these documents may not be comparable to information made public by United States companies subject to the reporting and disclosure requirements of the SEC.

Accordingly, information contained herein describing the Company's mineral deposits may not be comparable to similar information made public by U.S. companies subject to the reporting and disclosure requirements under the United States federal securities laws and the rules and regulations thereunder.

Definitions:

"Au" = gold, "oz" = ounces, "m" = meters, "km"= kilometers, "km²" = square kilometers, "g/t" = grams per tonne, "AFA" = annual acre feet, "PQ" = core drill holes, "C\$" = Canadian dollars, "US \$" or "\$" = United States dollars, "PFS" = Pre-Feasibility Study, "PEA" = Preliminary Economic Study, "MV" = Megavolts, "KW" = Kilowatts, "lbs" = pounds



Corporate Overview

| Capital Structure | Millions |
|---|----------|
| Shares Outstanding | 345.1 |
| Options Outstanding | 17.6 |
| Fully Diluted (Includes 8.3 million RSUs & 2.1 million DSUs) | 374.0 |
| Market Capitalization (C\$0.32 closing on TSX on March 28, 2024) | C\$101.2 |
| Cash and Short-term Investments (per the Q4 2023 Financials Statements published on March 28, 2024) | US\$9.1 |

| Ownership Structure | | | | | | |
|----------------------------|-------|--|--|--|--|--|
| Institutions and Funds | 35.0% | | | | | |
| Wheaton Precious Metals | 5.8% | | | | | |
| Management and Insiders | 4.9% | | | | | |

| Analyst Coverage | | | | | |
|---------------------------------------|------------------|--|--|--|--|
| 3L CAPITAL | Steve Therrien | | | | |
| BMO 🙆 Capital Markets | Brian Quast | | | | |
| Capital Creaced Grafy | Peter Bell | | | | |
| Desjardins | Jon Egilo | | | | |
| PARADIGM | Lauren McConnell | | | | |
| NATIONAL BANK FINANCIAL MARKETS | Rabi Nizami | | | | |
| PI FINANCIAL Average Arriven | Alex Terentiew | | | | |



2024: A Transformative Year for Black Pine

BLACK PINE SUMMARY

- A past producing, heap leach oxide gold mine in Southern Idaho
- A Liberty Gold track record at Black Pine of OXIDE GOLD resource growth
 - 2024 Resource: 3.21 Moz Au Indicated; 0.33 Moz Au Inferred⁽¹⁾
- A development pathway aimed at an environmentally simple, technically straightforward project with a supportive local community; targeting a low initial capex and rapid payback
 (1) See press release dated February 15, 2024



2024 CATALYSTS

- Drilling for Discovery: receive Modified Plan of Operations with a 36% increase to drill access area
- **Deliver an Updated Resource:** paired with Feasibility-level metallurgical studies
- Finish the Pre-Feasibility Study: wrapping economics around the Project
- Submit a Mine Plan of Operations: enter NEPA permitting timeline and demonstrate a path to production



Black Pine Mineral Resource February 2024

At a 0.2 g/t cut-off, the Mineral Resource contains ⁽¹⁾:

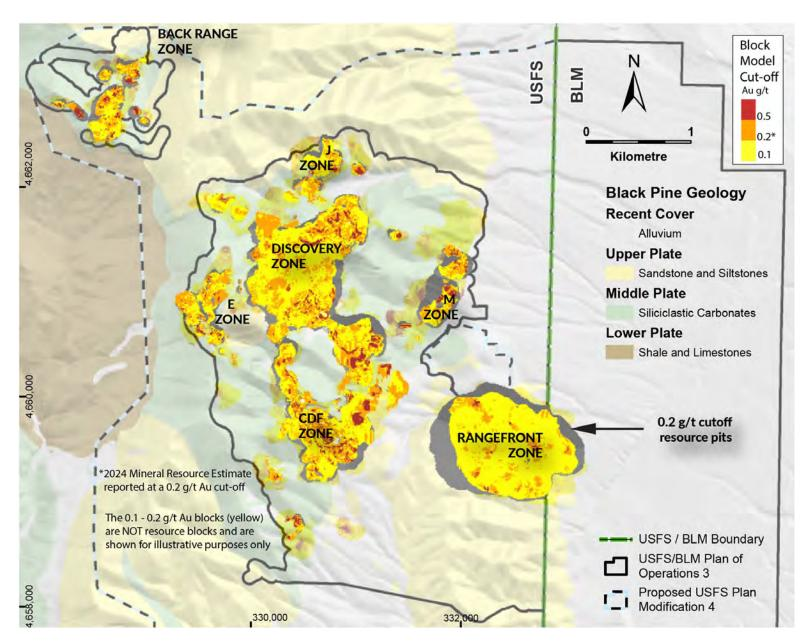
- An Indicated 203.8 million tonnes grading 0.49 g/t Au, containing **3,206,000 ounces** of gold.
- An Inferred 24.1 million tonnes grading 0.42 g/t Au, containing **325,000 ounces** of gold.

A high-grade subset of the Mineral Resource using a cutoff grade of 0.5 g/t Au within the 0.2 g/t Au cut-off Resource pit contains:

- An Indicated 54.2 million tonnes grading 1.01 g/t Au, containing **1,765,000 ounces** of gold.
- An Inferred 4.9 million tonnes grading 0.91 g/t Au, containing **143,000 ounces** of gold.

(1) Mineral resources are reported at a 0.2 g/t Au cut-off in consideration of potential open-pit mining and heap-leach processing. The mineral resources are constrained by pit optimizations using a gold price of USD \$1,800/ounce of gold. See press release dated <u>February 15, 2024</u>

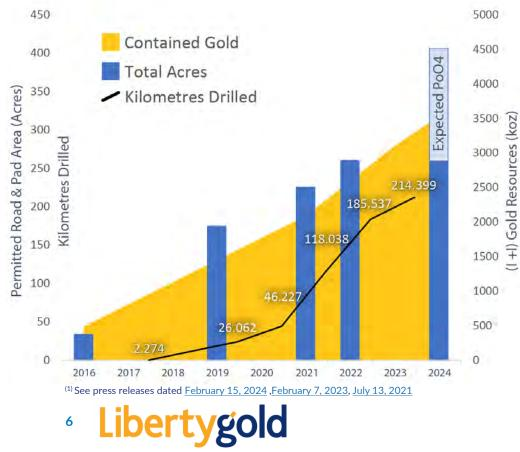


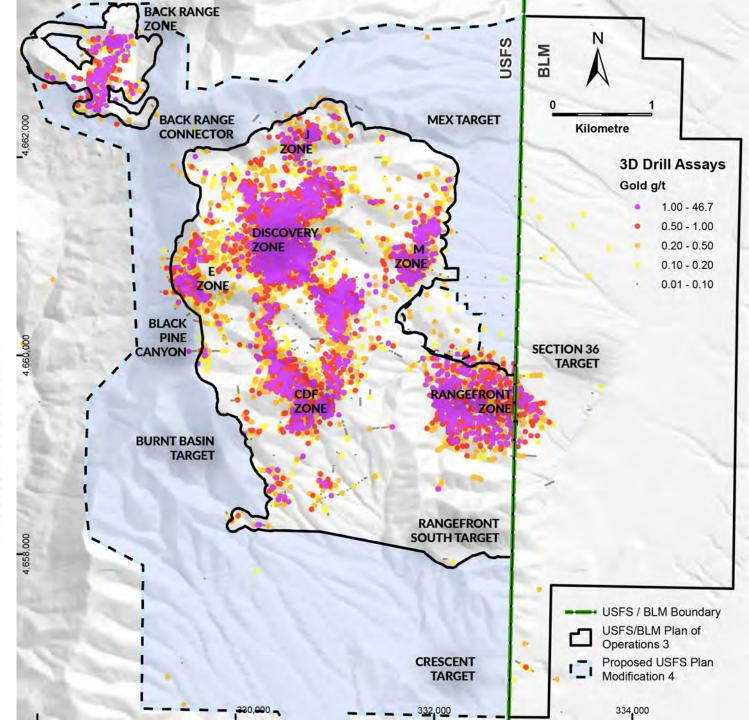


Black Pine Oxide Gold Resource vs Permit Growth

Permit expansion has preceded discovery and resource growth ⁽¹⁾ at Black Pine:

- Plan of Operations (PoO) #4 anticipated H1 2024
- Permitted road and pad area increased by 36%
- Drill access area increased by 40% to 40.3 km²





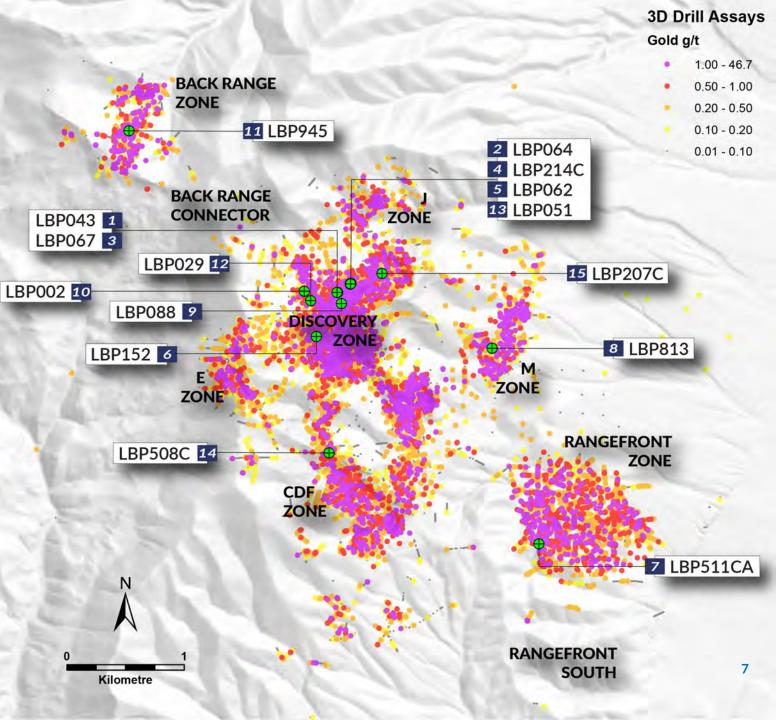
High Grade Oxide Gold Black Pine Drill Intercepts

SIGNIFICANT DRILL INTERCEPTS OVER 100 GRAM-METRES:

- Describe a strong and extensive gold system to the limit of drill testing
- Across all zones on the property
- Over a 6 x 3 km footprint

Liberty Gold Drilling - Higher Grades than Historic Holes

| Rank | Hole ID | From (m) | To (m) | Interval (m) | Aug/t | Au(g/t) X m | Year |
|------|----------|----------|--------|--------------|-------|-------------|------|
| 1 | LBP043 | 208.8 | 262.1 | 53.3 | 4.39 | 234.0 | 2019 |
| 2 | LBP064 | 112.8 | 175.3 | 62.5 | 3.38 | 211.3 | 2019 |
| 3 | LBP067C | 188.7 | 244.5 | 55.9 | 2.92 | 163.3 | 2019 |
| 4 | LBP214C | 124.2 | 171.6 | 47.4 | 3.32 | 157.4 | 2020 |
| 5 | LBP062 | 129.5 | 173.7 | 44.2 | 3.14 | 138.9 | 2019 |
| 6 | LBP152 | 219.5 | 315.5 | 96.0 | 1.44 | 138.6 | 2020 |
| 7 | LBP511CA | 274.3 | 368.8 | 94.5 | 1.45 | 137.1 | 2021 |
| 8 | LBP813 | 109.7 | 125.0 | 15.2 | 8.44 | 128.7 | 2023 |
| 9 | LBP088 | 257.6 | 318.5 | 61.0 | 2.10 | 128.3 | 2019 |
| 10 | LBP002 | 111.3 | 189.0 | 77.7 | 1.49 | 116.1 | 2017 |
| 11 | LBP945 | 74.7 | 106.7 | 32.0 | 3.40 | 108.7 | 2023 |
| 12 | LBP029 | 166.1 | 207.3 | 41.1 | 2.56 | 105.1 | 2019 |
| 13 | LBP051 | 131.1 | 172.2 | 41.1 | 2.51 | 103.5 | 2019 |
| 14 | LBP508C | 44.8 | 66.0 | 21.2 | 4.80 | 101.6 | 2021 |
| 15 | LBP207C | 114.9 | 146.9 | 32.0 | 3.16 | 101.2 | 2020 |



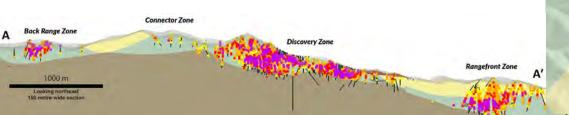
Black Pine Oxide Gold Upside Targets

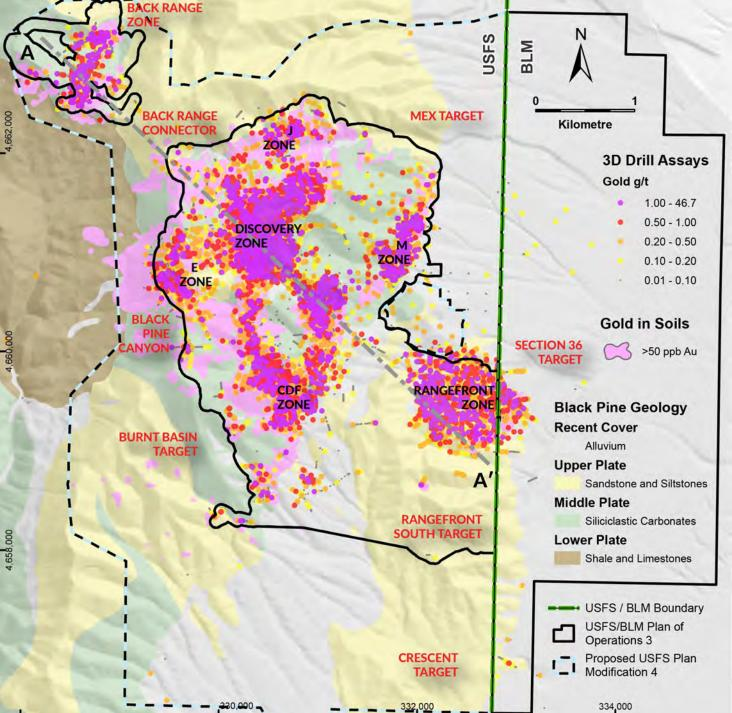
2024 drill targeting based on the Rangefront discovery model:

- Middle Plate rocks (green) host gold
- Upper Plate rocks (yellow) mask underlying gold resources
- Multiple strong, parallel gold mineralization trends in exposed Middle Plate rocks extend under cover
- Drilling through gold-in-soil anomalies in the Upper Plate at Rangefront has defined a 1.1 Moz and growing oxide gold resource within Middle Plate rocks

2024 exploration program to test extensions and parallel gold trends by drilling through the Upper Plate at the following targets:

 Rangefront South, MEX, Burnt Basin, Section 36, Back Range Connector & Back Range Zone





Bringing Black Pine Back to Production

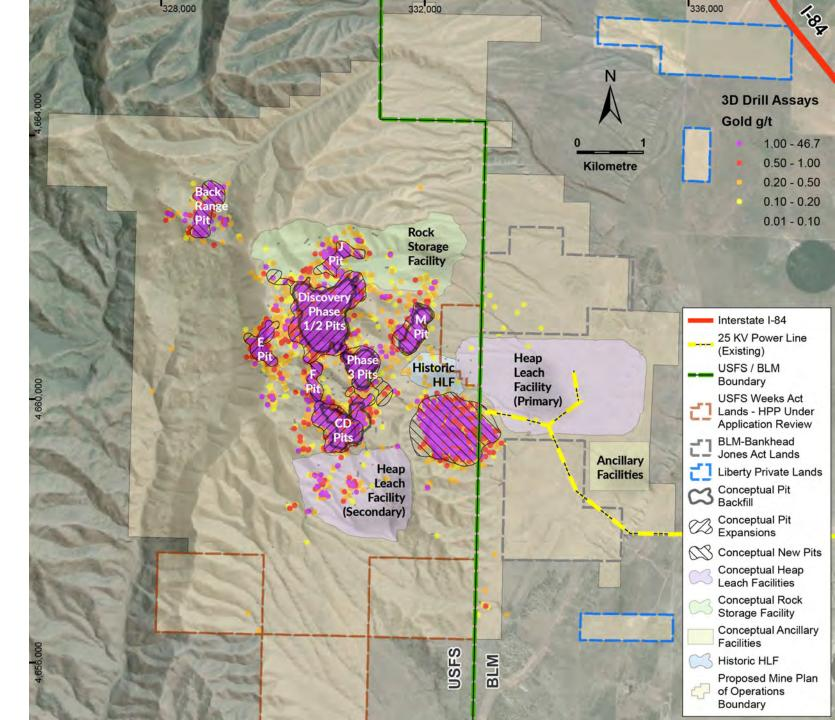
- Located in mining-friendly Idaho with excellent project access and strong local community relationship
- Pre-Feasibility Study completion 2024
- 100% of Process Water Rights secured
- Power supply at mine gate
- No timber values, no threatened nor endangered species, no groundwater in the mineralized area, no surface water
- Straight-forward, Run-of-Mine oxide gold

Mining Pre-Plan of Operations Submitted


- Submission made to State and Federal agencies, outlining project concept, potential infrastructure locations and baselines studies
- Permitting Timeline:

• Q4 2024 - Submit Mine Plan of Operations
• H2 2027 - Targeting a Decision Notice

* Libertygold



Black Pine Appendix



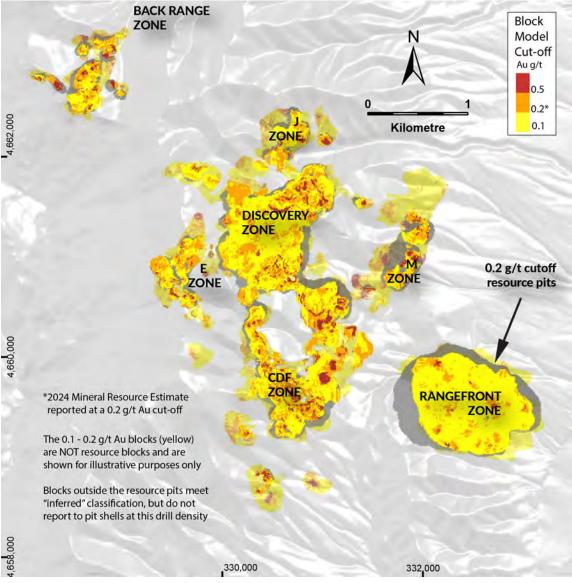
Black Pine Mineral Resource February 2024

| Black Pine 2024 Mineral Resource By Zone (1) | | | | | | | |
|--|----------------|-----------------|--------|-------------|-----------------------|------------------------|--|
| Zone | Classification | (000) tonnes | g/t Au | (000) oz Au | % Tonnes Ind & Inf | % oz Total Resource | |
| Discovery Zone | Indicated | 92,953 | 0.53 | 1,598 | 92 | 48 | |
| Discovery Zone | Inferred | 7,820 | 0.42 | 105 | 8 | 40 | |
| Dangafront Zona | Indicated | 78,009 | 0.44 | 1,098 | 93 | 34 | |
| Rangefront Zone | Inferred | 5,761 | 0.49 | 91 | 7 | 34 | |
| | Indicated | 19,996 | 0.40 | 259 | 87 | 8 | |
| CDF Zone | Inferred | 3,019 | 0.40 | 39 | 13 | 0 | |
| N4 7 | Indicated | 4,070 | 0.72 | 95 | 92 | 3 | |
| M Zone | Inferred | 349 | 0.36 | 4 | 8 | 5 | |
| Deals Dance Zone | Indicated | 4,693 | 0.62 | 94 | 90 | 3 | |
| Back Range Zone | Inferred | 547 | 0.56 | 10 | 10 | 3 | |
| E Zone | Indicated | 2,604 | 0.46 | 39 | 44 | 2 | |
| E Zone | Inferred | 3,334 | 0.33 | 35 | 56 | 2 | |
| 1.7eme | Indicated | 1,447 | 0.50 | 23 | 31 | 2 | |
| J Zone | Inferred | 3,256 | 0.39 | 41 | 69 | 2 | |
| Tatal Datas | Indicated | 203,771 | 0.49 | 3,206 | 89 | 91 | |
| Total Resource | Inferred | 24,085 | 0.42 | 325 | 11 | 9 | |

• Indicated resource ounces increased by **593,000 oz Au**, a 23% increase Indicated resource tonnes increased by 46,504,000 tonnes, a 30% increase

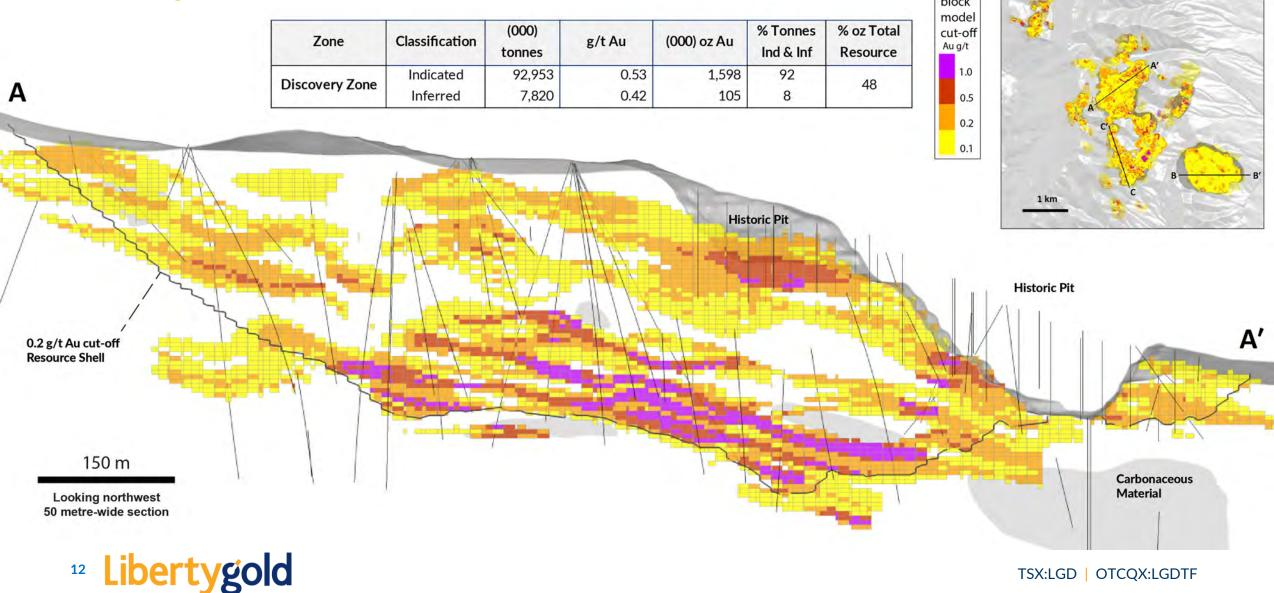
 Total (I+I) resource ounces increased by 435,000 oz Au, Total (I+I) resource tonnes increased by 35,469,000 tonnes



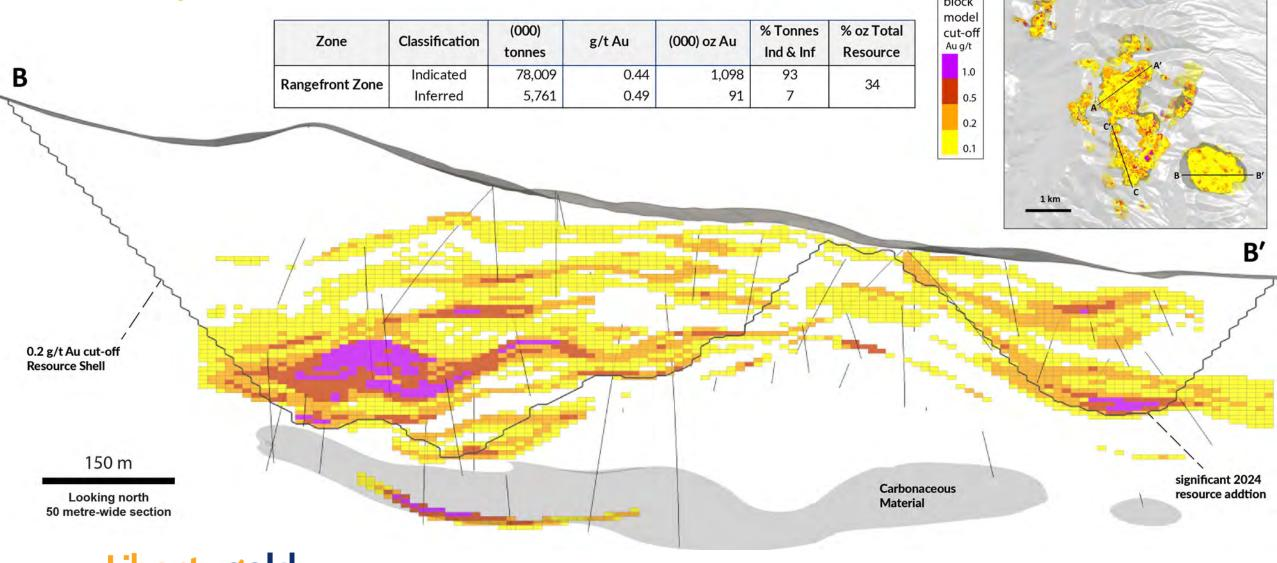


⁽¹⁾ Mineral resources are reported at a 0.2 g/t Au cut-off in consideration of potential open-pit mining and heap-leach processing. The mineral resources are constrained by pit optimizations using a gold price of USD \$1,800/ounce of gold. See press release dated <u>February 15, 2024</u>

Black Pine Mineral Resource – Discovery Zone Cross Section February 2024

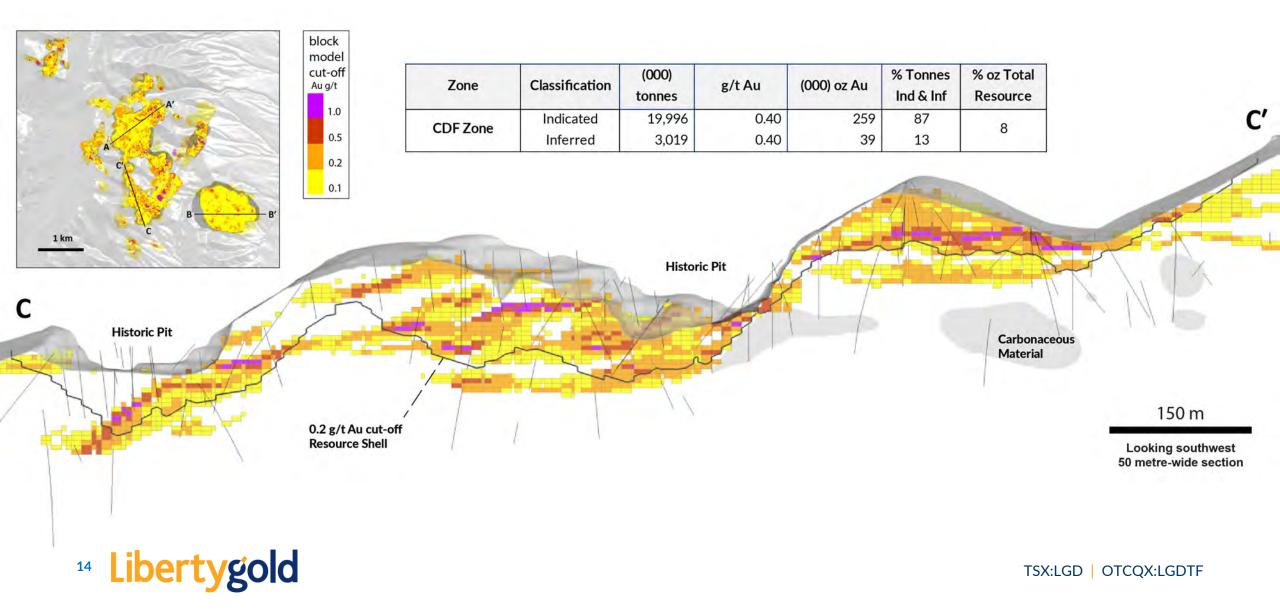


Black Pine Mineral Resource – Rangefront Zone Cross Section February 2024





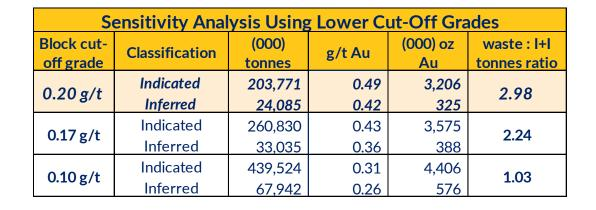
Black Pine Mineral Resource – CDF Zone Cross Section February 2024



Black Pine Mineral Resource – Sensitivity Analysis February 2024

| Resource Grade Distribution Within 0.2 g/t Au Pit | | | | | | | |
|---|----------------|-----------------|--------|----------------|--|--|--|
| Block cut- off grade | Classification | (000) tonnes | g/t Au | (000) oz Au | | | |
| 0.20 g/t | Indicated | 203,771 | 0.49 | 3,206 | | | |
| | Inferred | 24,085 | 0.42 | 325 | | | |
| 0.22 g/t | Indicated | 179,020 | 0.53 | 3,040 | | | |
| | Inferred | 20,932 | 0.45 | 303 | | | |
| 0.25 g/t | Indicated | 150,029 | 0.58 | 2,821 | | | |
| | Inferred | 16,725 | 0.51 | 271 | | | |
| 0.30 g/t | Indicated | 115,997 | 0.68 | 2,522 | | | |
| | Inferred | 12,245 | 0.59 | 232 | | | |
| 0.50 g/t | Indicated | 54,249 | 1.01 | 1,765 | | | |
| | Inferred | 4,922 | 0.91 | 143 | | | |

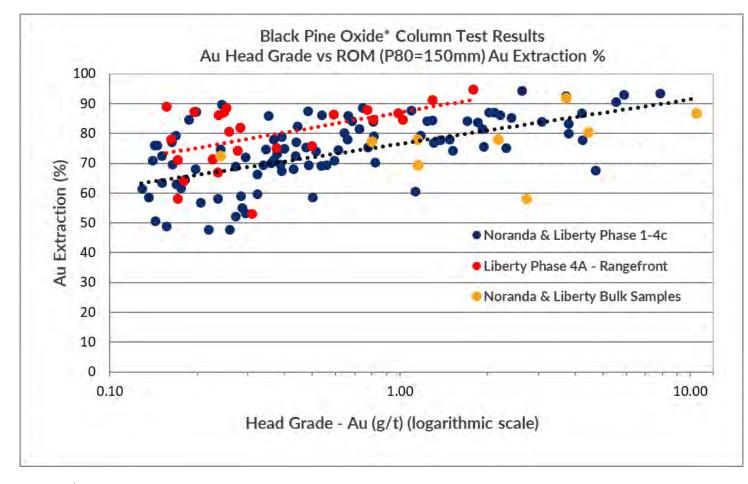
- The average grade of the deposit within the limits of the 0.20 g/t Au resource pit reflects a wide range of block grades. At successively higher cut-off grades, a sizeable portion of the deposit remains.
- At a block cut-off grade of 0.5 g/t Au, an indicated 1,765,000 ounces at an average grade of 1.01 g/t Au remains.
- Resource estimate shown in *bold and italics*



- Potential upside was examined by evaluating the block model down to successively lower cut-off grades with corresponding constraining resource pits, approaching the marginal cut-off grade.
- Considerable upside remains for resource expansion at lower cut-off grades in the course of carrying out future engineering studies.
- Resource estimate shown in *bold and italics*



Black Pine – Metallurgy and Mineral Processing




*Data from columns of lower gold solubility are not shown in the above graph. See press releases dated June 16, 2020, August 18, 2020, October 27, 2021, March 22, 2023 and March 14, 2024, for further details.

- 4 Phases of column test work completed on bulk samples and large-diameter drill core composites
- Rapid gold extraction with >80% of leachable gold extracted within 10 days is characteristic of the deposit
- Predictable correlation between head grade and gold extraction from very low gold grades to very high
- Gold recovery is largely insensitive to crush size across all ore types
- Phases 4B and 4C published March 2024 and Phase 5 testing in progress; expected to be final round
- Results support selection of ROM heap leaching with blended feed as the likely mineral processing solution



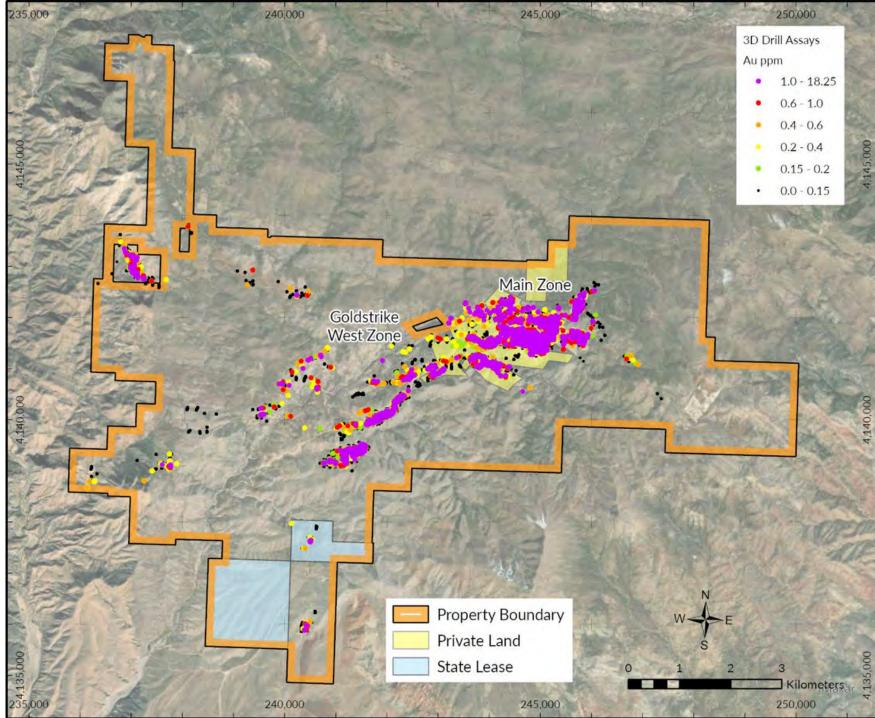
Goldstrike Southwestern Utah




Goldstrike Overview

- Located in mining-friendly SW Utah, 50 km by road NW of St. George
- 72 km² land package
- 100% owned, 2.5% NSR acquired for C\$7.2M
- Good project access; remote area
- Previously mined and reclaimed
- No timber values; no water in the mineralized area; no threatened nor endangered species
- Two potential ephemeral jurisdictional waters
- BLM surface rights, unpatented & patented mineral leases
- 2018 Mineral Resource & PEA

¹⁸ Libertygold



TV Tower Western Türkiye



TV Tower Overview

World Class Mineral Resources

- A significant mineral resource has already been defined in the indicated and inferred resource categories over six oxide and sulphide deposits
 - Indicated resource totalling 2.08 million ounces of gold equivalent
 - Inferred resource totalling 2.50 million ounces of gold equivalent

District Scale Exploration Potential

- Undrilled porphyry Cu-Au prospects include the extension of the Hilltop discovery, the large Columbaz North IP anomaly and the Tesbihçukuru target, where porphyry mineralisation outcrops
- Undrilled Au prospects include the Kartaldağ West and Kestanecik prospects that lie either side of known Kartaldağ deposit and the large Gümüşlük target

Mineral Resources at TV Tower

| | Denosit | Tonnes | Grade | | | Metal Content ('000) | | | | |
|------------------------|-----------------------|--------|----------|----------|--------|----------------------|---------|---------|---------|------------------------|
| | | (Mt) | Au (g/t) | Ag (g/t) | Cu (%) | Au Eq. (g/t) | Au (oz) | Ag (oz) | Cu (lb) | Au Eq. (oz) |
| Indicated Resources | TVT South | 59.19 | 0.28 | - | 0.17 | 0.57 | 540 | - | 218,393 | 1,084 ^(1;3) |
| | TVT North KCD | 23.10 | 0.63 | 27.6 | 0.16 | 1.34 | 470 | 20,500 | 78,900 | 996 ^(2;4) |
| Inferred Resources | TVT South | 104.45 | 0.23 | - | 0.16 | 0.44 | 761 | - | 359,589 | 1,475 ^(1;3) |
| | TVT North Columbaz | 35.53 | 0.36 | - | 0.12 | 0.59 | 409 | - | 93,153 | 674 ^(1;3) |
| | TVT North KCD | 10.77 | 0.15 | 45.7 | 0.06 | 1.01 | 53 | 15,800 | 14,900 | 351(2;4) |
| Total | All | 233.04 | 0.30 | 4.8 | 0.15 | 0.61 | 2,233 | 36,300 | 764,935 | 4,580 |

(1) Au Eq calculated using a Au:Ag ratio of \$1200:\$20 at 75% recovery and Cu at \$3.00/lb at 70% recovery.

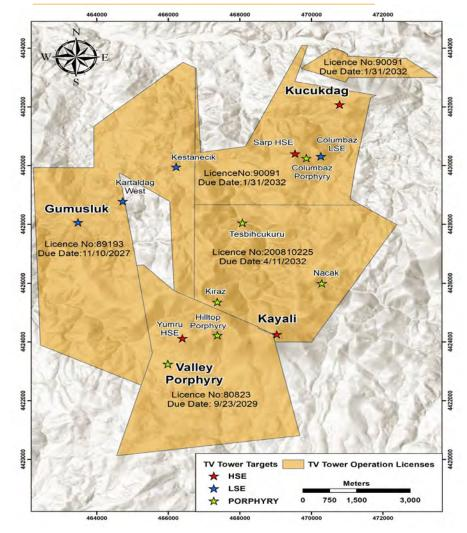
(2) Resources are calculated using cut-off grades of 0.2g/t Au for oxide gold, 0.2% Cu for supergene copper, and 0.4g/t Au Eq for Au-Cu porphyry.

(3) Resources are calculated using a cut-off grade of 0.5g/t Au Eq.

(4) Au Eq calculated using a Cu price of \$3.40/lb, Au price of \$1600/oz, Cu recovery of 87%, and Au recovery 65%.



District Scale Potential



People

Board of Directors



Rob Pease – Board Chair Former President & CEO of Sabina Gold & Silver; Former Strategic Advisor and Director of Richfield Ventures; Former President & CEO of Terrane Metals



Wendy Louis, CPA, CA Former VP Finance and CFO of Sabina Gold & Silver; Former VP Finance of Goldcorp Inc.





Cal Everett – CEO & Director Founder, former President & CEO of Axemen Resource Capital; Former Institutional Sales & Capital Markets at PI Financial; Former Investment Advisor at BMO Nesbitt Burns

Greg Etter Former SVP, Global Government Relations, Security and Lands of Kinross Gold Corporation; Former VP and Executive Aide to the Chairman of Newmont Mining Corporation



Lisa Wade

Former VP, Environmental, Reclamation and Closure at Goldcorp Inc.; Formerly with Newmont, environmental and social matters



Barbara Womersley

Chartered Professional in Human Resources; Formerly with Barrick Gold, Lundin Mining and Yukon Zinc

Management Team



Jon Gilligan – President & Chief Operating Officer

Former VP for Torex Gold; Former VP Technical Services, Exploration and Projects Development for SSR Mining; Senior roles in technical services and mine operations at BHP

Peter Shabestari – VP Exploration

Former Senior Geologist for Fronteer Gold; Former Project Geologist for BHP, Kinross and AngloGold



Joanna Bailey – CFO & Corporate Secretary Formerly with Pricewaterhouse Coopers LLC; Former Finance Team for Fronteer Gold



Darin Smith – Senior VP Corporate Development

Former VP Corporate Development Kirkland Lake Gold; Former Investment Banker BMO Capital Markets



Sustainable Exploration & Development

Our Values

- We place people first
- We grow hand in hand with the communities around us
- We build for a net positive impact
- We lead with integrity, transparency & accountability

Our Purpose

In September 2023, we published the <u>2nd Annual Environmental</u>, <u>Social and Governance Report</u> outlining our purpose of developing resources to unlock shareholder value and enhance community wellbeing.

22 Libertygold



Corporate Inquiries 604.632.4677 info@libertygold.ca

610– 815 West Hastings Street Vancouver, BC V6C 1B4 www.libertygold.ca